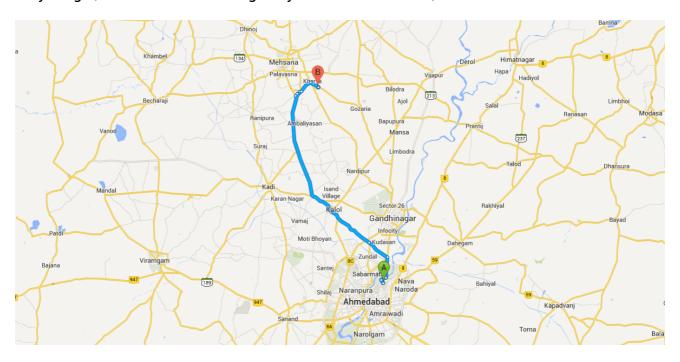


Drive 70.0 km, 1 h 15 min

📤 This route has tolls.

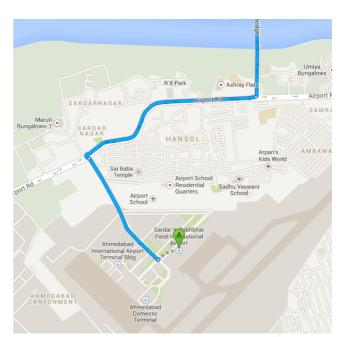
Directions from Sardar Vallabhbhai Patel International Airport, Airport Road, Sardar Nagar, Hansol, Ahmedabad, Gujarat, 380003 to Shree S.K.Patel College of Pharmaceiutical Education and Research, Ganpat University., S.K.Patel College Of Pharmcy Ganpat Vidyanagar, Mehsana-Gozaria Highway Mehsana - 382711, INDIA



Sardar Vallabhbhai Patel International Airport, Airport Road, Sardar Nagar, Hansol, Ahmedabad, Gujarat, 380003 India

## Drive along **Airport Rd** and **Gandhinagar** - **Ahmedabad Rd**

		8.0 km / 12 min
1.	Head southwest	11 m
2.	Turn <b>right</b> toward <b>Airport Rd (i)</b> Go through 1 roundabout	10km
3.	At the roundabout, take the <b>3rd</b> ex <b>Rd</b> 1 Pass by the park (on the left	it onto <b>Airport</b>
		1.6 km



1 of 3 07/08/13 2:33 PM

4. At the roundabout, take the 1st exit onto Gandhinagar - Ahmedabad Rd

- Go through 1 roundabout
- 1 Pass by Shankh Mandir (on the left in 5.2 km)

5.3 km

## Drive along GJ SH 41

61.4 km / 1 h 1 min

- At the roundabout, take the 2nd exit onto Koba-Adalaj Rd
  - 1 Pass by Tej Ave (on the right in 6.0 km)

- 6.2 km

- 6. At Adalaj Cir, take the 2nd exit onto GJ SH 41/GJ SH 71
  - ① Continue to follow GJ SH 41

A Partial toll road

— 46.8 km

7. Turn **right** 

— 58 m

8. Turn left

1.1 km

9. Turn right toward GJ SH 219

- 1.0 km

10. Turn right toward GJ SH 219

- 400 m

11. Continue straight onto GJ SH 219

- 3.5 km

Turn right at Jagudan Chokdi onto GJ SH
 217/GJ SH 73

① Continue to follow GJ SH 73

2.4 km

## Drive to your destination

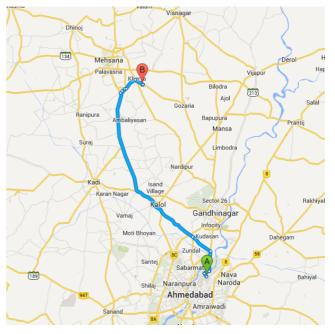
13. Turn right

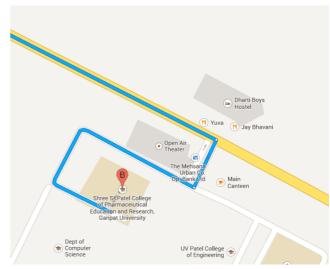
- 110 m

14. Turn right

1 Destination will be on the left

- 500 m





2 of 3 07/08/13 2:33 PM





Shree S.K.Patel College of Pharmaceiutical Education and Research, Ganpat University., S.K.Patel College Of Pharmcy Ganpat Vidyanagar, Mehsana-Gozaria Highway Mehsana - 382711, INDIA

GJ 382711, India

These directions are for planning purposes only. You may find that construction projects, traffic, weather, or other events may cause conditions to differ from the map results, and you should plan your route accordingly. You must obey all signs or notices regarding your route.

Map data ©2013 Google

3 of 3 07/08/13 2:33 PM